Mount Olive Comprehensive Transportation Plan (CTP)



NCDOT Transportation Planning Branch March 2014

Transportation Planning for the Future

Purpose

Identify existing and future transportation deficiencies

Generate information decision-makers can use to guide future transportation decisions

Primary Objectives

Reduce traffic congestion

Improve safety

Product

Comprehensive Transportation Plan

Comprehensive Transportation Plan

Multimodal

- > Highway
- Public Transportation and Rail
- ➢ Bicycle
- Pedestrian

Recommendations

>Existing, Needs Improvement, Recommended

Highway Categories

Freeways, Expressways, Boulevards, Other Major Thoroughfares and Minor Thoroughfares

Mount Olive CTP Finishing Schedule

March – April 2014: CTP Adoptions (towns of Mount Olive and Calypso, Wayne County Planning Board, Wayne and Duplin Counties)

March 2014: Eastern Carolina RPO Endorsement

May 2014: Board of Transportation (BOT) Adoption

May – June 2014: Study Close Out (CTP report, additional documentation, organization and storage of CTP files)

Mount Olive County CTP Proposals

 ★30+ Highway Recommendations
➢ On Primary Roads (US, NC): Upgrade US 117 to a Freeway

On Secondary Roads (Minor roads)

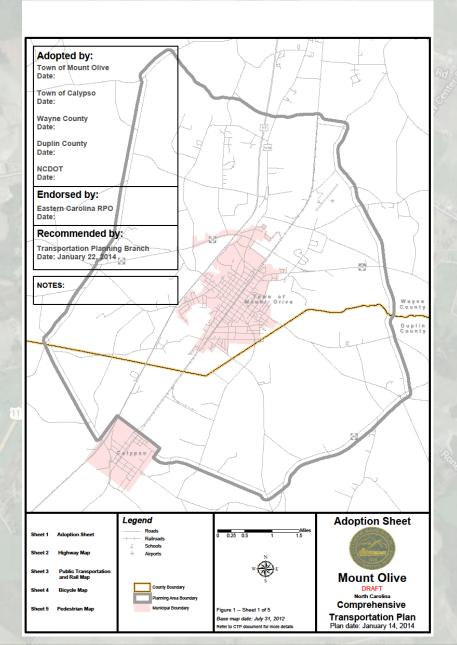
10+ Public Transportation Recommendations
Park-and-Ride Locations

15+ Bicycle Recommendations ># On-Road, # Off-Road

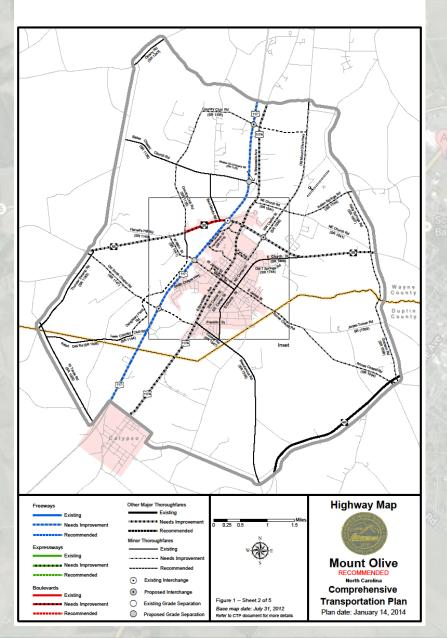
Multi-Use Paths

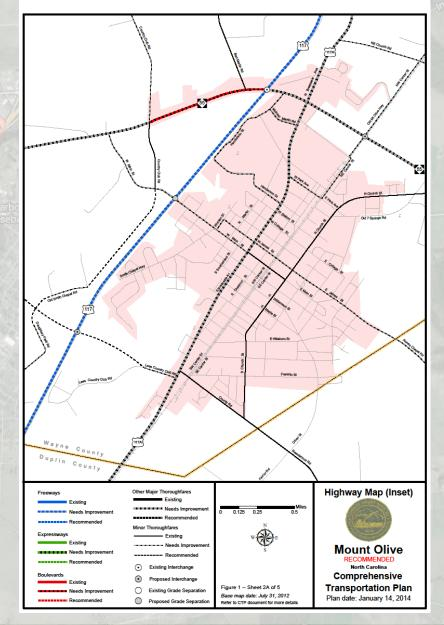
15+ Pedestrian Recommendations
6-foot Sidewalks

CTP Adoption Map

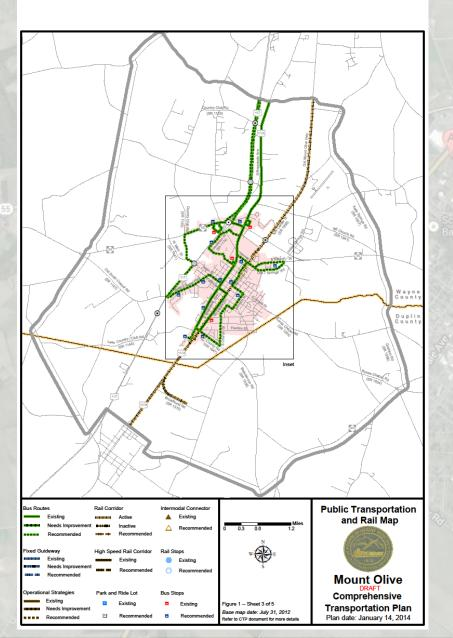


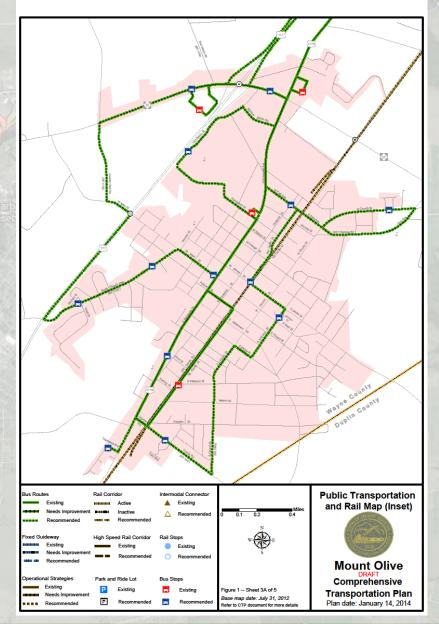
CTP Highway Maps



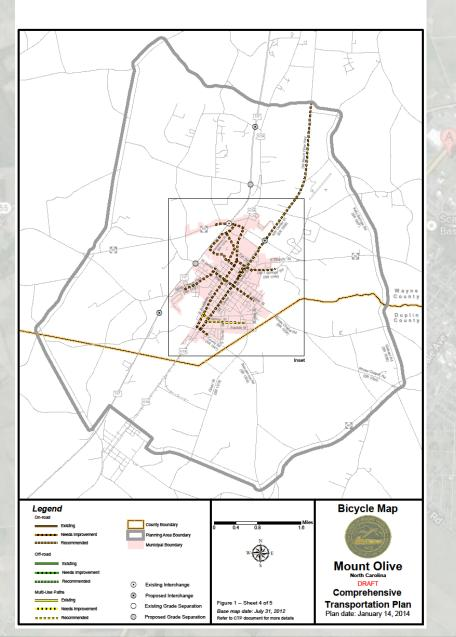


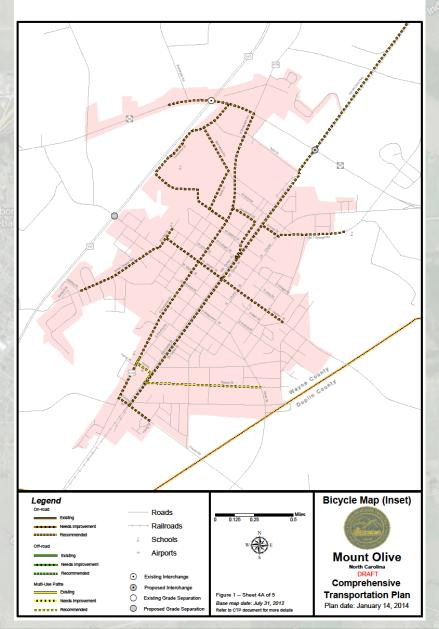
CTP Public Transportation / Rail Maps



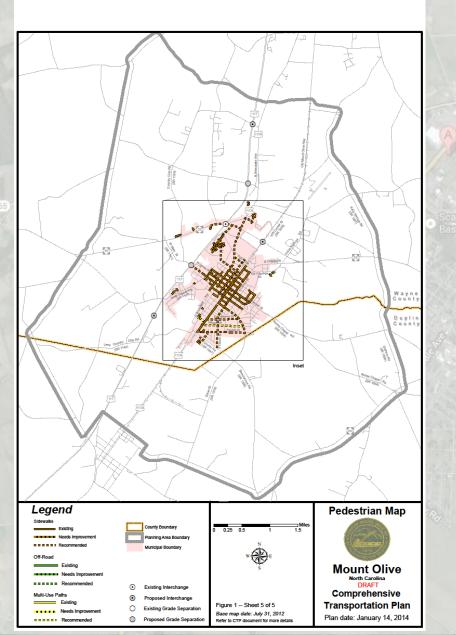


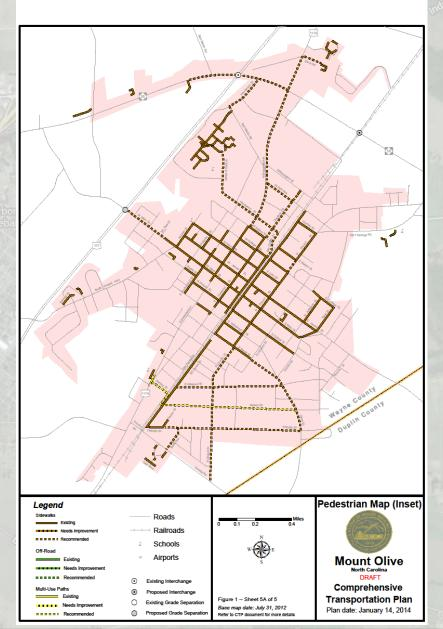
CTP Bicycle Maps





CTP Pedestrian Maps





A Comprehensive Transportation Plan Does NOT...

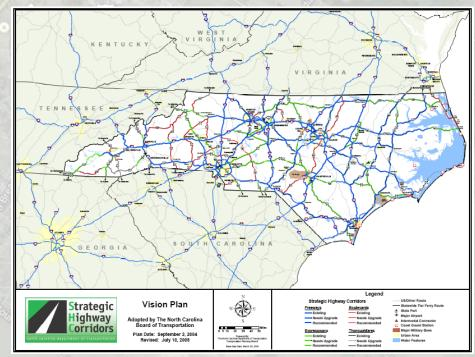
Make a promise to build roads

Determine a pinpoint location of new roads

Strategic Highway Corridors

The primary purpose of the Strategic Highway Corridors (SHC) initiative is to provide a network of high-speed, safe, reliable highways throughout North Carolina

The SHC is a long-range transportation plan for vital corridors in all regions of the state – US 117 is part of the statewide Strategic Highway Corridors Plan



Where Does A CTP Fit in The Big Picture?

Projects would be selected from a CTP for inclusion in the Transportation Improvement Program (TIP)

 TIP is a 5-year planning document and funding schedule Comprehensive Transportation Plan (25-30 Year Plan)

 The CTP has a 25-30 year time span and is not fiscally constrained TIP (5 Year Plan)

What Are The Benefits of Having a CTP?

- Common long range vision
- Stronger ties to Local priorities
- Better integration of transportation planning with land use
- Documentation used as a guide for future development and transportation decisions
- Project details passed on to project development
- Reduced right-of-way and construction costs
- Minimize of impacts to natural and human environment

CTP Steering Committee Members

Names	Representatives
Charles Brown	Town Manager, Town of Mount Olive
Sherry Davis	Town of Mount Olive / Administrative Assistant
Danny Keel	Town of Mount Olive Inspections
Jammie Royall	Town of Mount Olive Public Works
Arlene Talton	Town of Mount Olive Clerk
Brian Rhodes	Town of Mount Olive Chief of Police
Ray McDonald, Sr.	Mayor, Town of Mount Olive
Kenneth Lee	Correctory Mount Olive Planning Board
Lee Nichols 55	Department of Commerce / DCA
Connie Price	Wayne County Planning Board
Tyler Barwick	Mount Olive Chamber of Commerce
Gene Lee	Town Board Commissioner
Hosea Manley	Town Board Commissioner
Steve Keen	Wayne County Commissioner
Ed Cromartie	Wayne County Commissioner
Carlos Moya-Astudillo	NCDOT/TPB – Project Engineer
James Upchurch	NCDOT/TPB
Travis Marshall	NCDOT/TPB Maplewood
Alex Rickard	Eastern Carolina Rural Planning Organization
Patrick Flanagan	Eastern Carolina Rural Planning Organization
Robert Lewis	NCDOT
Tim Little	NCDOT
Chris Pendergraph	NCDOT
William 'Luther' Thompson	NCDOT
Doug Connor	Attorney (Wayne/Duplin) Counties
Tony Jones	Local Farmer
Jeff Brogden	Mount Olive College Maintenance
Philip Kerstetter	President Mount Olive College
Mary Miller	Local Business Owner
Reggie Strickland	Local Farmer
Tim Blake	Mount Olive Pickle Company
Randall Tyndall	Duplin County Planner
Steve Moore	Duplin County
Rosemarie Smith	Duplin County
Terry Jordan	Gateway Goldsboro

CONTACT INFORMATION

Mount Olive CTP web - https://connect.ncdot.gov/projects/planning/Pages/CTP-Details.aspx?study_id=Mount Olive

Contact:

Carlos Moya-Astudillo, El Project Engineer Phone: (919) 707-0934 E-mail: <u>cemoya@ncdot.gov</u>

Contact:

Patrick Flanagan Eastern Carolina Rural Planning Organization (ECRPO) Phone: (252) 638-3185 ex. 3031 E-mail: pflanagan@eccog.org

